Brevard County Local Residential Market Metrics - 2024 Single-Family Homes Zip Codes*



Zip Code and USPS Pref. City Name**	Closed Sales	Y/Y % Chg.	Closed Sales Paid in Cash	Y/Y % Chg.	Median Sale Price	Y/Y % Chg.	Average Sale Price	Y/Y % Chg.
Brevard County	9,440	-2.7%	2,287	-10.6%	\$375,000	4.5%	\$457,196	4.0%
32754 - Mims	129	-29.1%	30	-26.8%	\$375,000	11.1%	\$394,602	1.6%
32780 - Titusville	451	-9.6%	116	-16.5%	\$332,000	3.8%	\$348,458	2.6%
32796 - Titusville	328	-4.9%	68	-6.8%	\$310,000	5.6%	\$329,671	8.0%
32901 - Melbourne	233	-6.4%	89	-8.2%	\$315,750	3.7%	\$324,652	0.0%
32903 - Indialantic	130	-21.7%	63	-7.4%	\$727,500	3.2%	\$937,551	11.4%
32904 - Melbourne	451	-10.2%	108	-18.2%	\$420,000	0.0%	\$437,696	-0.9%
32905 - Palm Bay	256	-8.6%	60	-25.0%	\$293,500	8.1%	\$319,279	3.2%
32907 - Palm Bay	914	-1.6%	167	1.8%	\$332,495	-1.6%	\$334,533	-1.6%
32908 - Palm Bay	579	-7.1%	86	8.9%	\$335,648	0.8%	\$337,842	1.9%
32909 - Palm Bay	1,269	-1.0%	215	-3.2%	\$337,495	-0.7%	\$346,061	-0.7%
32920 - Cape Canaveral	13	-58.1%	5	-64.3%	\$650,000	21.5%	\$694,385	25.8%
32922 - Cocoa	120	-16.7%	43	-14.0%	\$221,500	1.2%	\$263,475	6.0%
32926 - Cocoa	271	-21.9%	52	-37.3%	\$358,000	3.8%	\$390,753	9.3%
32927 - Cocoa	370	0.8%	60	-20.0%	\$319,450	2.7%	\$324,261	1.8%
32931 - Cocoa Beach	95	-4.0%	45	9.8%	\$800,000	0.0%	\$976,346	-0.9%
32934 - Melbourne	186	-3.6%	63	16.7%	\$500,000	-2.9%	\$566,403	-1.2%
32935 - Melbourne	435	-10.3%	120	-19.5%	\$309,950	6.9%	\$339,528	5.8%
32937 - Satellite Beach	270	-10.6%	79	-21.0%	\$599,500	0.3%	\$752,608	7.7%
32940 - Melbourne	1,157	23.0%	324	-5.5%	\$599,870	9.1%	\$642,810	7.3%
32949 - Grant	229	32.4%	48	9.1%	\$421,125	22.0%	\$457,653	4.8%
32950 - Malabar	55	-12.7%	18	20.0%	\$575,000	1.8%	\$667,652	10.8%
32951 - Melbourne Beach	165	3.8%	73	-14.1%	\$839,000	8.3%	\$1,153,154	12.1%
32952 - Merritt Island	306	-3.2%	107	-19.5%	\$480,000	-2.0%	\$640,956	-3.6%
32953 - Merritt Island	305	-0.3%	80	-2.4%	\$529,500	1.8%	\$541,148	2.1%
32955 - Rockledge	685	1.9%	142	-21.1%	\$390,500	0.8%	\$461,369	-3.7%
32976 - Sebastian	52	0.0%	26	62.5%	\$377,990	-11.5%	\$386,224	-10.9%

^{*}Some zip codes included in this report may serve residential properties in multiple counties; statistics presented for these zip codes include properties not located in this county.

Each MLS listing used in the production of these statistics was assigned to a zip code according the address provided in the listing (after an address verification/standardization process).

**The U.S. Postal Service designates a single "preferred" city name to every zip code. Some zip codes also have one or more "acceptable" city names in addition to the preferred name.

Produced by Florida Realtors® with data provided by Florida's multiple listing services. Statistics for each month compiled from MLS feeds on the 15th day of the following month.

Data released on Friday, January 24, 2025. Next yearly data release is TBD.

Brevard County Local Residential Market Metrics - 2024 Single-Family Homes Zip Codes*



Zip Code and USPS Pref. City Name**	Dollar Volume	Y/Y % Chg.	Pct. of Orig. List Price Received	Y/Y % Chg.	Median Time to Contract	Y/Y % Chg.	New Listings	Y/Y % Chg.
Brevard County	\$4.3 Billion	1.2%	96.9%	-0.4%	42 Days	55.6%	12,626	7.0%
32754 - Mims	\$50.9 Million	-28.0%	95.7%	-1.4%	31 Days	14.8%	165	7.1%
32780 - Titusville	###########	-7.3%	95.9%	-0.6%	44 Days	51.7%	628	1.3%
32796 - Titusville	###########	2.7%	96.8%	-0.4%	44 Days	33.3%	476	10.7%
32901 - Melbourne	\$75.6 Million	-6.4%	95.0%	-1.8%	39 Days	56.0%	351	15.8%
32903 - Indialantic	#######################################	-12.7%	94.1%	-1.3%	54 Days	100.0%	242	26.7%
32904 - Melbourne	###########	-10.9%	96.0%	-1.9%	45 Days	80.0%	551	-11.7%
32905 - Palm Bay	\$81.7 Million	-5.6%	95.2%	-2.6%	42 Days	68.0%	368	4.0%
32907 - Palm Bay	############	-3.2%	97.3%	0.0%	45 Days	55.2%	1,240	9.7%
32908 - Palm Bay	###########	-5.3%	98.1%	-0.4%	60 Days	50.0%	901	21.8%
32909 - Palm Bay	############	-1.7%	97.2%	-0.7%	55 Days	41.0%	1,724	4.2%
32920 - Cape Canaveral	\$9.0 Million	-47.3%	95.6%	0.4%	25 Days	47.1%	29	-21.6%
32922 - Cocoa	\$31.6 Million	-11.6%	95.1%	-0.2%	42 Days	40.0%	178	-13.2%
32926 - Cocoa	###########	-14.7%	96.3%	-0.7%	42 Days	68.0%	346	-4.4%
32927 - Cocoa	############	2.6%	96.7%	0.0%	35 Days	45.8%	455	3.4%
32931 - Cocoa Beach	\$92.8 Million	-4.9%	93.0%	0.5%	71 Days	57.8%	134	2.3%
32934 - Melbourne	###########	-4.8%	94.8%	-1.5%	53 Days	112.0%	254	7.6%
32935 - Melbourne	#######################################	-5.1%	96.0%	-0.4%	36 Days	50.0%	589	9.3%
32937 - Satellite Beach	###########	-3.7%	94.8%	-1.4%	44 Days	83.3%	366	0.0%
32940 - Melbourne	###########	31.9%	98.7%	0.7%	18 Days	-5.3%	1,418	27.2%
32949 - Grant	############	38.7%	97.1%	-0.5%	42 Days	61.5%	248	3.8%
32950 - Malabar	\$36.7 Million	-3.2%	95.1%	0.1%	68 Days	19.3%	80	1.3%
32951 - Melbourne Beach	###########	16.3%	93.3%	-1.2%	51 Days	10.9%	276	21.6%
32952 - Merritt Island	#######################################	-6.6%	94.8%	-0.8%	54 Days	86.2%	379	-3.1%
32953 - Merritt Island	###########	1.8%	95.9%	-0.3%	35 Days	25.0%	396	2.9%
32955 - Rockledge	#######################################	-1.8%	98.0%	-0.4%	37 Days	105.6%	792	0.9%
32976 - Sebastian	\$20.1 Million	-10.9%	93.6%	-3.6%	53 Days	76.7%	85	14.9%

^{*}Some zip codes included in this report may serve residential properties in multiple counties; statistics presented for these zip codes include properties not located in this county.

Each MLS listing used in the production of these statistics was assigned to a zip code according the address provided in the listing (after an address verification/standardization process).

**The U.S. Postal Service designates a single "preferred" city name to every zip code. Some zip codes also have one or more "acceptable" city names in addition to the preferred name.

Produced by Florida Realtors® with data provided by Florida's multiple listing services. Statistics for each month compiled from MLS feeds on the 15th day of the following month.

Data released on Friday, January 24, 2025. Next yearly data release is TBD.

Brevard County Local Residential Market Metrics - 2024 Single-Family Homes Zip Codes*



Zip Code and USPS Pref. City Name**	New Pending Sales	Y/Y % Chg.	Pending Inventory	Y/Y % Chg.	Active Inventory	Y/Y % Chg.	Months Supply of Inventory	Y/Y % Chg.
Brevard County	10,176	-0.6%	757	-13.4%	3,020	23.7%	3.8	26.7%
32754 - Mims	130	-7.1%	7	-50.0%	40	-2.4%	3.7	37.0%
32780 - Titusville	467	-11.7%	21	-50.0%	156	24.8%	4.2	40.0%
32796 - Titusville	382	3.2%	49	145.0%	118	32.6%	4.3	38.7%
32901 - Melbourne	264	2.3%	19	18.8%	86	50.9%	4.4	63.0%
32903 - Indialantic	147	-10.9%	14	75.0%	72	132.3%	6.6	200.0%
32904 - Melbourne	444	-21.7%	26	-54.4%	124	19.2%	3.3	32.0%
32905 - Palm Bay	290	-6.1%	20	-9.1%	91	35.8%	4.3	48.3%
32907 - Palm Bay	999	2.8%	76	-12.6%	286	25.4%	3.8	31.0%
32908 - Palm Bay	663	-3.6%	73	-11.0%	272	55.4%	5.6	64.7%
32909 - Palm Bay	1,349	-3.4%	93	-31.6%	491	20.3%	4.6	21.1%
32920 - Cape Canaveral	18	-43.8%	3	50.0%	5	0.0%	4.6	142.1%
32922 - Cocoa	143	-10.1%	14	40.0%	50	25.0%	5.0	51.5%
32926 - Cocoa	296	-14.0%	27	-12.9%	75	13.6%	3.3	43.5%
32927 - Cocoa	410	6.2%	30	7.1%	96	14.3%	3.1	14.8%
32931 - Cocoa Beach	97	-6.7%	3	-62.5%	43	53.6%	5.4	58.8%
32934 - Melbourne	215	9.7%	16	77.8%	68	30.8%	4.4	37.5%
32935 - Melbourne	484	-2.4%	26	-10.3%	128	45.5%	3.5	59.1%
32937 - Satellite Beach	288	-8.3%	22	10.0%	82	13.9%	3.6	24.1%
32940 - Melbourne	1,221	26.7%	91	26.4%	250	30.2%	2.6	8.3%
32949 - Grant	228	10.1%	11	-67.6%	62	26.5%	3.2	-5.9%
32950 - Malabar	60	-10.4%	5	-16.7%	23	4.5%	5.0	19.0%
32951 - Melbourne Beach	169	-2.3%	8	-33.3%	84	16.7%	6.1	13.0%
32952 - Merritt Island	328	3.5%	16	-42.9%	96	2.1%	3.8	5.6%
32953 - Merritt Island	333	4.7%	30	66.7%	82	-13.7%	3.2	-13.5%
32955 - Rockledge	713	-1.1%	53	-29.3%	129	-5.8%	2.3	-4.2%
32976 - Sebastian	50	0.0%	4	-50.0%	31	40.9%	7.2	41.2%

^{*}Some zip codes included in this report may serve residential properties in multiple counties; statistics presented for these zip codes include properties not located in this county.

Each MLS listing used in the production of these statistics was assigned to a zip code according the address provided in the listing (after an address verification/standardization process).

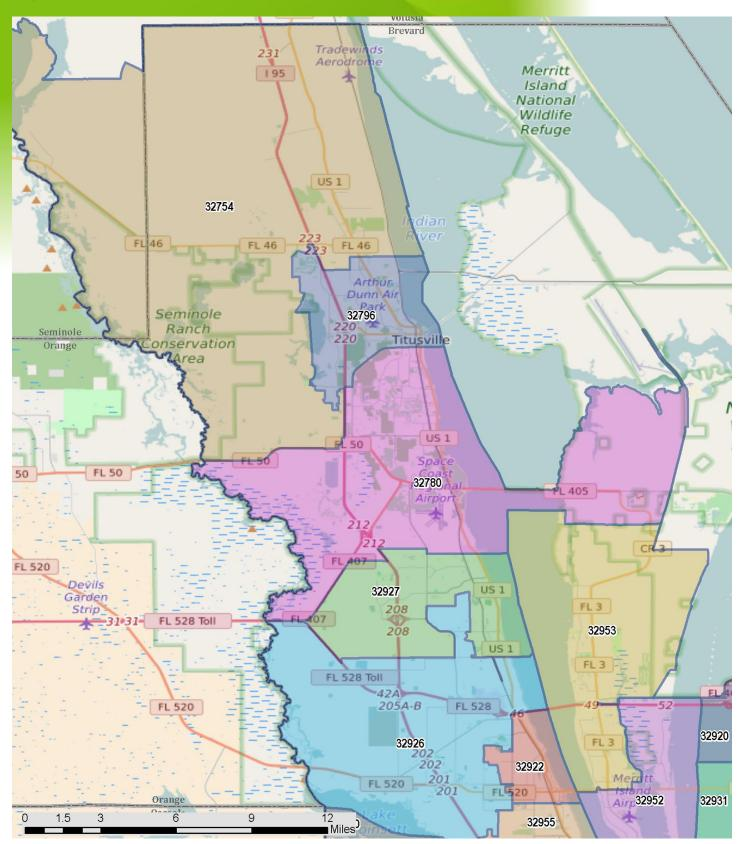
**The U.S. Postal Service designates a single "preferred" city name to every zip code. Some zip codes also have one or more "acceptable" city names in addition to the preferred name.

Produced by Florida Realtors® with data provided by Florida's multiple listing services. Statistics for each month compiled from MLS feeds on the 15th day of the following month.

Data released on Friday, January 24, 2025. Next yearly data release is TBD.

Brevard County Local Residential Market Metrics - 2024 Reference Map* - Northern Brevard County Zip Codes



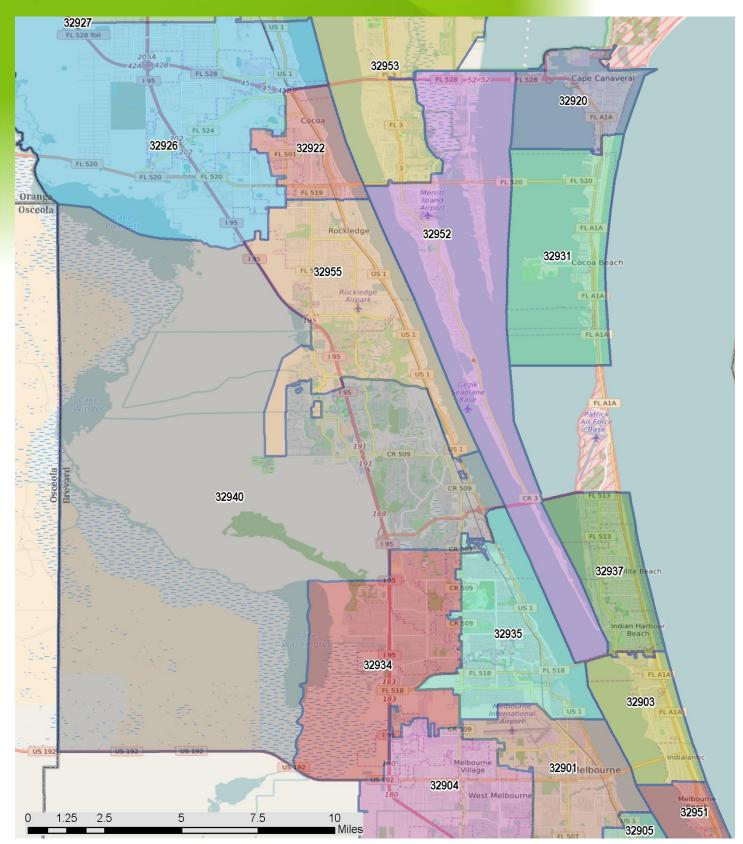


^{*}These maps are provided to give a general sense of the location of the zip codes included in this report, but they are not guaranteed to be accurate or up-to-date, and were not used in the production of the statistics presented in this report. Rather, each MLS listing used in the production of these statistics was assigned to a zip code according the address provided in the listing (after an address verification/standardization process).

Produced by Florida Realtors® with data provided by Florida's multiple listing services. Statistics for each month compiled from MLS feeds on the 15th day of the following month. Data released on Friday, January 24, 2025. Next yearly data release is TBD.

Brevard County Local Residential Market Metrics - 2024 Reference Map* - Central Brevard County Zip Codes



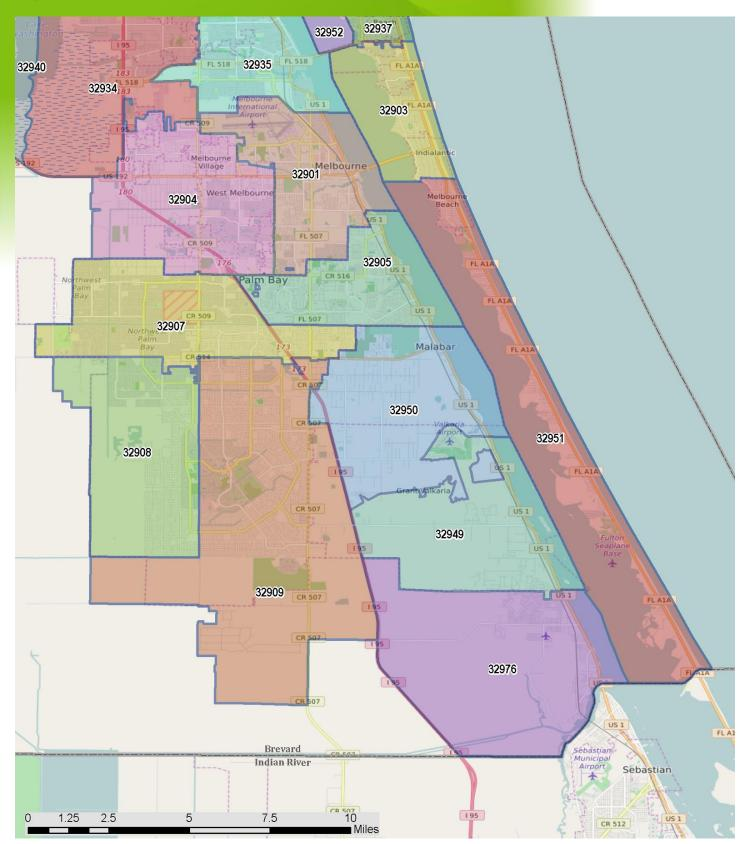


^{*}These maps are provided to give a general sense of the location of the zip codes included in this report, but they are not guaranteed to be accurate or up-to-date, and were not used in the production of the statistics presented in this report. Rather, each MLS listing used in the production of these statistics was assigned to a zip code according the address provided in the listing (after an address verification/standardization process).

Produced by Florida Realtors® with data provided by Florida's multiple listing services. Statistics for each month compiled from MLS feeds on the 15th day of the following month. Data released on Friday, January 24, 2025. Next yearly data release is TBD.

Brevard County Local Residential Market Metrics - 2024 Reference Map* - Southern Brevard County Zip Codes





^{*}These maps are provided to give a general sense of the location of the zip codes included in this report, but they are not guaranteed to be accurate or up-to-date, and were not used in the production of the statistics presented in this report. Rather, each MLS listing used in the production of these statistics was assigned to a zip code according the address provided in the listing (after an address verification/standardization process).

Produced by Florida Realtors® with data provided by Florida's multiple listing services. Statistics for each month compiled from MLS feeds on the 15th day of the following month. Data released on Friday, January 24, 2025. Next yearly data release is TBD.