Brevard County Local Residential Market Metrics - 2024 Townhouses and Condos Zip Codes*



Zip Code and USPS Pref. City Name**	Closed Sales	Y/Y % Chg.	Closed Sales Paid in Cash	Y/Y % Chg.	Median Sale Price	Y/Y % Chg.	Average Sale Price	Y/Y % Chg.
Brevard County	2,160	-10.2%	1,111	-16.6%	\$295,000	-0.8%	\$359,712	1.7%
32754 - Mims	20	42.9%	4	300.0%	\$299,990	-8.9%	\$303,552	-7.1%
32780 - Titusville	169	-34.7%	63	-51.5%	\$195,000	-6.3%	\$215,693	-12.5%
32796 - Titusville	26	-21.2%	14	40.0%	\$249,500	5.1%	\$287,965	-8.5%
32901 - Melbourne	47	-16.1%	24	-14.3%	\$262,400	-3.8%	\$362,602	-4.9%
32903 - Indialantic	148	2.1%	87	2.4%	\$518,000	11.4%	\$636,987	16.7%
32904 - Melbourne	52	-1.9%	26	-10.3%	\$193,950	-11.8%	\$209,906	-5.1%
32905 - Palm Bay	133	-7.0%	56	-17.6%	\$180,000	-10.0%	\$194,946	-8.6%
32907 - Palm Bay	1	N/A	0	N/A	\$300,000	N/A	\$300,000	N/A
32908 - Palm Bay	0	N/A	0	N/A	(No Sales)	N/A	(No Sales)	N/A
32909 - Palm Bay	5	-37.5%	0	-100.0%	\$310,000	3.3%	\$362,000	20.0%
32920 - Cape Canaveral	264	1.1%	146	-9.9%	\$327,500	-1.1%	\$357,580	5.9%
32922 - Cocoa	62	-4.6%	52	8.3%	\$127,000	4.7%	\$272,829	0.8%
32926 - Cocoa	11	-21.4%	3	0.0%	\$198,000	4.2%	\$200,864	2.3%
32927 - Cocoa	20	-44.4%	12	-14.3%	\$248,750	-0.4%	\$249,499	-1.2%
32931 - Cocoa Beach	261	-13.0%	138	-26.2%	\$370,000	-7.5%	\$429,514	-6.9%
32934 - Melbourne	18	50.0%	9	50.0%	\$321,250	-5.5%	\$260,444	-14.6%
32935 - Melbourne	141	-10.2%	73	-12.0%	\$175,000	-7.9%	\$214,615	0.9%
32937 - Satellite Beach	232	-17.4%	127	-14.8%	\$399,900	-5.3%	\$468,357	-6.5%
32940 - Melbourne	227	8.6%	104	-6.3%	\$335,000	6.1%	\$347,603	8.9%
32949 - Grant	1	N/A	0	N/A	\$1,700,000	N/A	\$1,700,000	N/A
32950 - Malabar	0	N/A	0	N/A	(No Sales)	N/A	(No Sales)	N/A
32951 - Melbourne Beach	94	-6.0%	56	-16.4%	\$520,000	4.1%	\$637,772	3.0%
32952 - Merritt Island	63	21.2%	34	-12.8%	\$180,000	-14.7%	\$248,327	13.1%
32953 - Merritt Island	55	-29.5%	31	-27.9%	\$245,000	8.9%	\$285,809	2.6%
32955 - Rockledge	106	-14.5%	49	-16.9%	\$265,000	0.1%	\$266,255	-0.9%
32976 - Sebastian	4	-55.6%	3	-50.0%	\$150,000	-9.1%	\$164,250	-6.3%

^{*}Some zip codes included in this report may serve residential properties in multiple counties; statistics presented for these zip codes include properties not located in this county.

Each MLS listing used in the production of these statistics was assigned to a zip code according the address provided in the listing (after an address verification/standardization process).

**The U.S. Postal Service designates a single "preferred" city name to every zip code. Some zip codes also have one or more "acceptable" city names in addition to the preferred name.

Produced by Florida Realtors® with data provided by Florida's multiple listing services. Statistics for each month compiled from MLS feeds on the 15th day of the following month.

Data released on Friday, January 24, 2025. Next yearly data release is TBD.

Brevard County Local Residential Market Metrics - 2024 Townhouses and Condos Zip Codes*



			D : (0 : 1: 1					
Zip Code and USPS Pref. City Name**	Dollar Volume	Y/Y % Chg.	Pct. of Orig. List Price Received	Y/Y % Chg.	Median Time to Contract	Y/Y % Chg.	New Listings	Y/Y % Chg.
Brevard County	###########	-8.7%	94.1%	-2.0%	57 Days	111.1%	3,529	7.5%
32754 - Mims	\$6.1 Million	32.8%	90.9%	-7.7%	288 Days	2518.2%	1	-97.0%
32780 - Titusville	\$36.5 Million	-42.9%	94.2%	-3.5%	46 Days	64.3%	276	-4.8%
32796 - Titusville	\$7.5 Million	-27.9%	95.8%	-0.3%	55 Days	17.0%	44	12.8%
32901 - Melbourne	\$17.0 Million	-20.2%	94.6%	-4.0%	32 Days	166.7%	97	29.3%
32903 - Indialantic	\$94.3 Million	19.2%	95.6%	-0.2%	64 Days	100.0%	235	18.1%
32904 - Melbourne	\$10.9 Million	-6.9%	95.1%	-1.3%	56 Days	154.5%	88	46.7%
32905 - Palm Bay	\$25.9 Million	-15.0%	94.6%	-2.0%	55 Days	71.9%	244	14.0%
32907 - Palm Bay	\$300,000	N/A	95.2%	N/A	109 Days	N/A	0	N/A
32908 - Palm Bay	(No Sales)	N/A	(No Sales)	N/A	(No Sales)	N/A	0	N/A
32909 - Palm Bay	\$1.8 Million	-25.0%	98.4%	-0.1%	56 Days	166.7%	12	9.1%
32920 - Cape Canaveral	\$94.4 Million	7.2%	92.5%	-3.0%	69 Days	155.6%	433	8.5%
32922 - Cocoa	\$16.9 Million	-3.9%	88.3%	-4.8%	119 Days	124.5%	72	24.1%
32926 - Cocoa	\$2.2 Million	-19.6%	91.6%	-5.9%	42 Days	281.8%	18	20.0%
32927 - Cocoa	\$5.0 Million	-45.1%	95.1%	1.2%	84 Days	115.4%	33	-17.5%
32931 - Cocoa Beach	#######################################	-19.0%	93.5%	-0.8%	68 Days	88.9%	466	-3.3%
32934 - Melbourne	\$4.7 Million	28.1%	93.8%	-2.8%	69 Days	176.0%	22	10.0%
32935 - Melbourne	\$30.3 Million	-9.3%	93.0%	-3.3%	62 Days	264.7%	253	22.2%
32937 - Satellite Beach	#######################################	-22.8%	94.0%	-1.4%	53 Days	71.0%	418	4.0%
32940 - Melbourne	\$78.9 Million	18.3%	97.1%	0.8%	39 Days	69.6%	318	20.9%
32949 - Grant	\$1.7 Million	N/A	94.5%	N/A	29 Days	N/A	1	0.0%
32950 - Malabar	(No Sales)	N/A	(No Sales)	N/A	(No Sales)	N/A	0	N/A
32951 - Melbourne Beach	\$60.0 Million	-3.2%	94.1%	-3.1%	80 Days	116.2%	173	23.6%
32952 - Merritt Island	\$15.6 Million	37.0%	92.4%	-2.8%	58 Days	176.2%	89	-11.9%
32953 - Merritt Island	\$15.7 Million	-27.6%	94.2%	-2.0%	48 Days	200.0%	90	-19.6%
32955 - Rockledge	\$28.2 Million	-15.3%	94.6%	-3.5%	39 Days	105.3%	138	11.3%
32976 - Sebastian	\$657,000	-58.4%	94.3%	-3.2%	54 Days	440.0%	9	0.0%

^{*}Some zip codes included in this report may serve residential properties in multiple counties; statistics presented for these zip codes include properties not located in this county.

Each MLS listing used in the production of these statistics was assigned to a zip code according the address provided in the listing (after an address verification/standardization process).

**The U.S. Postal Service designates a single "preferred" city name to every zip code. Some zip codes also have one or more "acceptable" city names in addition to the preferred name.

Produced by Florida Realtors® with data provided by Florida's multiple listing services. Statistics for each month compiled from MLS feeds on the 15th day of the following month.

Data released on Friday, January 24, 2025. Next yearly data release is TBD.

Brevard County Local Residential Market Metrics - 2024 Townhouses and Condos Zip Codes*



Zip Code and USPS Pref. City Name**	New Pending Sales	Y/Y % Chg.	Pending Inventory	Y/Y % Chg.	Active Inventory	Y/Y % Chg.	Months Supply of Inventory	Y/Y % Chg.
Brevard County	2,272	-8.2%	167	-19.7%	1,226	33.1%	6.8	47.8%
32754 - Mims	17	-19.0%	0	-100.0%	0	-100.0%	0.0	-100.0%
32780 - Titusville	174	-27.2%	12	-40.0%	93	43.1%	6.6	120.0%
32796 - Titusville	25	-30.6%	2	-66.7%	15	114.3%	6.9	176.0%
32901 - Melbourne	55	-9.8%	7	0.0%	44	158.8%	11.2	211.1%
32903 - Indialantic	130	-5.8%	8	-76.5%	84	20.0%	6.8	17.2%
32904 - Melbourne	58	0.0%	6	100.0%	19	72.7%	4.4	76.0%
32905 - Palm Bay	133	-18.4%	7	-22.2%	87	52.6%	7.8	62.5%
32907 - Palm Bay	0	N/A	0	N/A	0	N/A	0.0	N/A
32908 - Palm Bay	0	N/A	0	N/A	0	N/A	0.0	N/A
32909 - Palm Bay	4	-50.0%	0	N/A	5	400.0%	12.0	700.0%
32920 - Cape Canaveral	279	4.5%	14	0.0%	141	17.5%	6.4	16.4%
32922 - Cocoa	67	-6.9%	6	20.0%	27	-20.6%	5.2	-17.5%
32926 - Cocoa	16	33.3%	3	N/A	4	N/A	4.4	N/A
32927 - Cocoa	18	-51.4%	1	0.0%	10	-9.1%	6.0	62.2%
32931 - Cocoa Beach	277	-12.9%	22	-8.3%	192	29.7%	8.8	49.2%
32934 - Melbourne	21	50.0%	2	0.0%	8	0.0%	5.3	-33.8%
32935 - Melbourne	159	-5.4%	15	0.0%	87	70.6%	7.4	89.7%
32937 - Satellite Beach	259	-13.4%	32	23.1%	141	22.6%	7.3	49.0%
32940 - Melbourne	241	8.6%	16	33.3%	92	58.6%	4.9	48.5%
32949 - Grant	1	N/A	0	N/A	0	-100.0%	0.0	N/A
32950 - Malabar	0	N/A	0	N/A	0	N/A	0.0	N/A
32951 - Melbourne Beach	98	11.4%	3	-72.7%	73	52.1%	9.3	60.3%
32952 - Merritt Island	70	22.8%	1	-80.0%	30	-6.3%	5.7	-23.0%
32953 - Merritt Island	53	-36.1%	3	-50.0%	37	42.3%	8.1	102.5%
32955 - Rockledge	109	0.9%	5	150.0%	34	30.8%	3.8	52.0%
32976 - Sebastian	8	14.3%	2	100.0%	2	-33.3%	6.0	50.0%

^{*}Some zip codes included in this report may serve residential properties in multiple counties; statistics presented for these zip codes include properties not located in this county.

Each MLS listing used in the production of these statistics was assigned to a zip code according the address provided in the listing (after an address verification/standardization process).

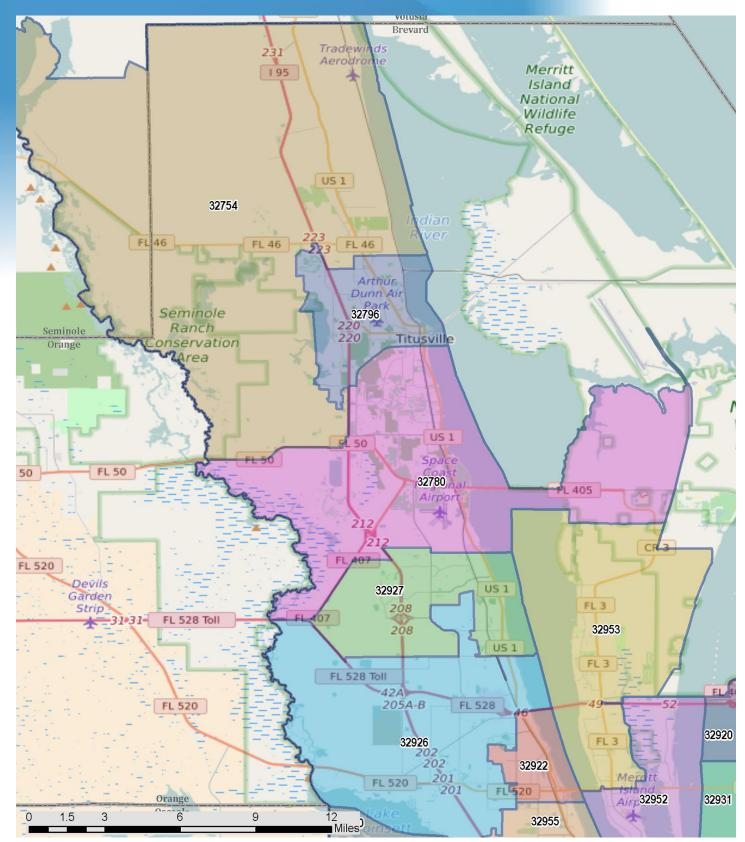
**The U.S. Postal Service designates a single "preferred" city name to every zip code. Some zip codes also have one or more "acceptable" city names in addition to the preferred name.

Produced by Florida Realtors® with data provided by Florida's multiple listing services. Statistics for each month compiled from MLS feeds on the 15th day of the following month.

Data released on Friday, January 24, 2025. Next yearly data release is TBD.

Brevard County Local Residential Market Metrics - 2024 Reference Map* - Northern Brevard County Zip Codes



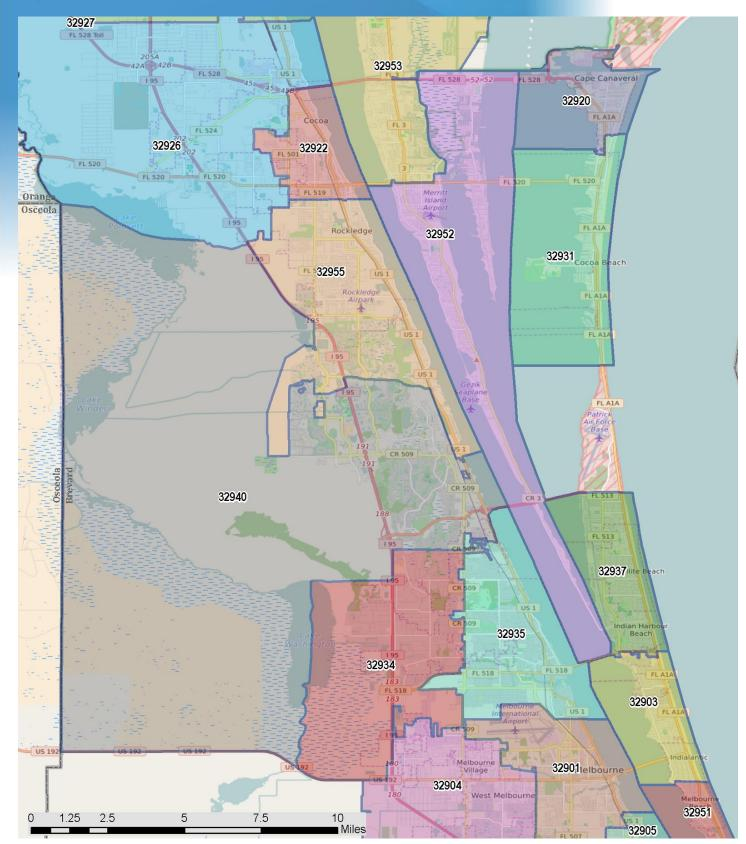


^{*}These maps are provided to give a general sense of the location of the zip codes included in this report, but they are not guaranteed to be accurate or up-to-date, and were not used in the production of the statistics presented in this report. Rather, each MLS listing used in the production of these statistics was assigned to a zip code according the address provided in the listing (after an address verification/standardization process).

Produced by Florida Realtors® with data provided by Florida's multiple listing services. Statistics for each month compiled from MLS feeds on the 15th day of the following month. Data released on Friday, January 24, 2025. Next yearly data release is TBD.

Brevard County Local Residential Market Metrics - 2024 Reference Map* - Central Brevard County Zip Codes



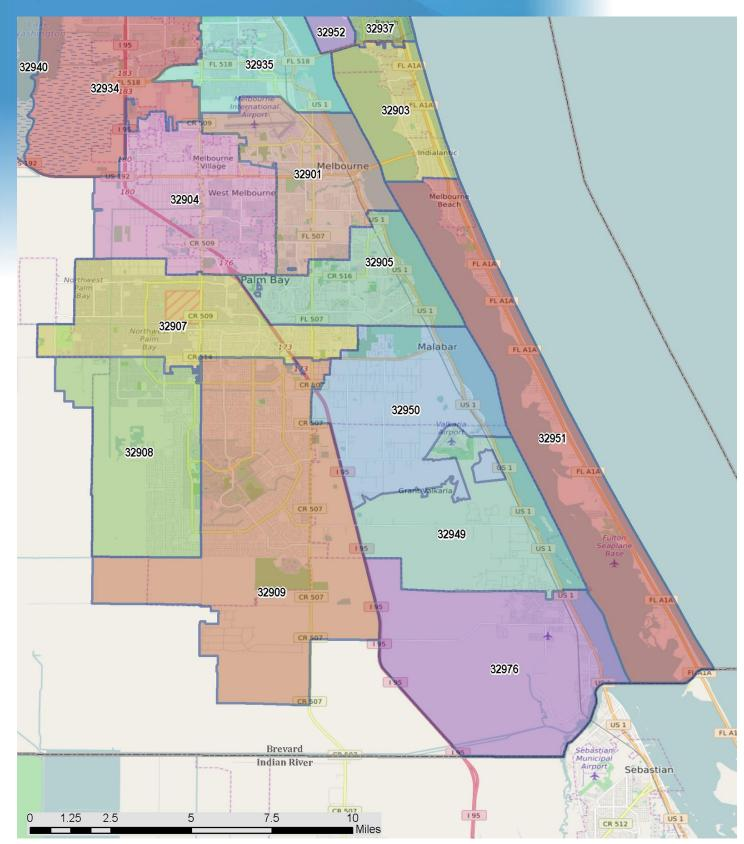


^{*}These maps are provided to give a general sense of the location of the zip codes included in this report, but they are not guaranteed to be accurate or up-to-date, and were not used in the production of the statistics presented in this report. Rather, each MLS listing used in the production of these statistics was assigned to a zip code according the address provided in the listing (after an address verification/standardization process).

Produced by Florida Realtors® with data provided by Florida's multiple listing services. Statistics for each month compiled from MLS feeds on the 15th day of the following month. Data released on Friday, January 24, 2025. Next yearly data release is TBD.

Brevard County Local Residential Market Metrics - 2024 Reference Map* - Southern Brevard County Zip Codes





^{*}These maps are provided to give a general sense of the location of the zip codes included in this report, but they are not guaranteed to be accurate or up-to-date, and were not used in the production of the statistics presented in this report. Rather, each MLS listing used in the production of these statistics was assigned to a zip code according the address provided in the listing (after an address verification/standardization process).

Produced by Florida Realtors® with data provided by Florida's multiple listing services. Statistics for each month compiled from MLS feeds on the 15th day of the following month. Data released on Friday, January 24, 2025. Next yearly data release is TBD.